Skeffington


This leaflet is one of a series produced to promote circular walking throughout the county. You can obtain others in the series by visiting your local library, Tourist Information Centre or download them from www.leics.gov.uk/paths.



It is advisable to wear suitable footwear when walking. Stout shoes or walking boots are recommended. Some stretches of the route follow minor country roads. Beware of traffic approaching from both directions. If possible stay on the verge, if not walk in single file on the right hand side of the road. Enjoy the walks, whilst observing the Countryside Code.

contact details: Access Officer, Community Services Department, County Hall. Telephone: 0116 305 8160 Fax: 0116 305 7965 Minicom: 0116 305 7334 email: footpaths@leics.gov.uk Website: www.leics.gov.uk/paths

The information in this leaflet is available in other formats on request.



Walk 1: ^{31/2} km (2^{1/4} miles), allow 1 hour, rough surfaced tracks and farmland.

From the grass triangle in Skeffington, walk up the lane back towards the A47 and cross with care to the track (Skeffington Wood Road), opposite.

When the bridleway crosses, turn right and follow it across the fields to reach a brook. Cross the bridge and head up hill passing to the left of Welsh Myers Farm.


(B) On reaching the track leading to Skeffington Lodge Farm, turn right

• As the track bends to the left, go straight onto the footpath through the fields to meet with the A47 again.

Cross with care to continue on the footpath opposite. This eventually meets up with the cul-de-sac where the walk started.

Walk 2: ^{81/2} km (5^{1/4} miles), allow 3 hours, a mixture of arable and pasture, muddy in places

From the grass triangle on Main Street, walk down into the cul-de-sac. Ignoring the footpath sign on the left, continue to the end of the road and follow the footpath on the right between Homestead Cottage and Overdale, leading to Rolleston.





• Walk along the track as far as a gate and enter the field passing a barn on the right. Keep the hedge on the right through this and the next field, then cross an open field to reach a gap in the hedge by a waymark post. With the hedge now on your left, bear slightly right across this field to cross a footbridge and stile. Head slightly to the right of a large house ahead (Skeffington Vale) and cross its drive.

2 Continue in the same direction to cross a second drive, with a thatched house off to the left. Go over a footbridge and stile before ascending through the middle of a very large field. Aim slightly left of the houses ahead, cross a stile and rough ground to reach the road at Rolleston.

Rolleston Hall, built 1955-1958 incorporates part of the original house dating back to 16th/17th Century. The west tower of St. John Baptist Church, in the grounds of the Hall, probably dates from the 13th century.

This section of roadway is designated as a bridleway.

3 Turn left and walk away from the village to a wellsigned junction where you can see the lake of Rolleston Hall ahead. Now turn left and head east on the bridleway towards Tugby, with Crow Wood on the right. The path is well marked and soon bears right through two gates about 100m apart. Cross the fields, to a narrow bridge on the left. Then follow the waymarkers uphill to eventually reach Tugby along a surfaced path passing to the right of the three houses ahead.

6 Walk up Main Street into the village, then turn left into Chapel Lane. *Note the Fox and Hounds public house is just up on the right.* Continue up the path to the right, passing "Meadowcroft" on the right, then through a small metal gate and onto a narrow path.

6 After crossing a stile in the hedge on the right, follow the path across several fields and stiles to reach the A47 road. Cross this very busy road with great care, turn left and walk along the grass verge towards Skeffington.

7 Just before reaching industrial buildings and a tall aerial on the left of the road, enter the fields on the right, taking the bridle path towards Skeffington Wood Road. On reaching the track leading to Skeffington Lodge Farm, turn left and follow direction of **Walk 1** from point **C** to return to the start.

The routes are clearly marked with bold, yellow topped waymarker posts and waymarker discs with the Parish Walks symbol.



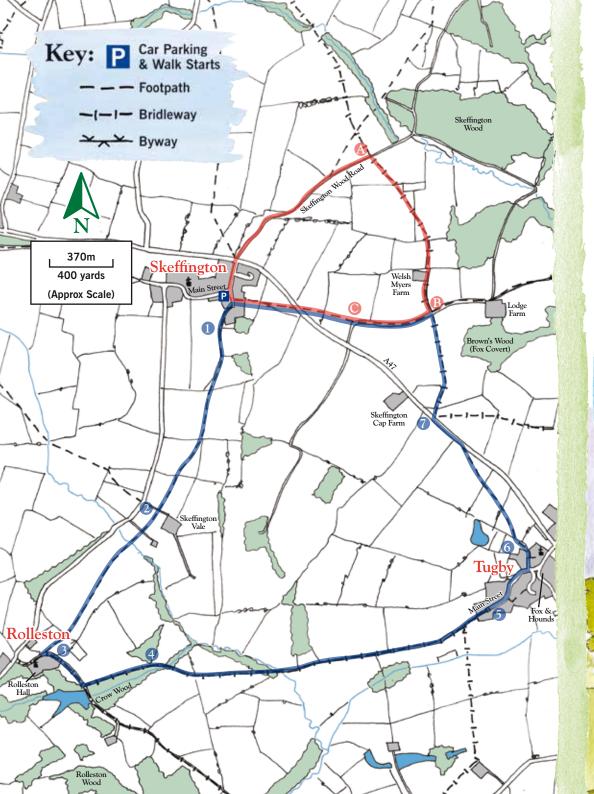
Walking - Be fit and well

Walking is a form of excercise that is suitable and enjoyable for all ages. It's a free and fun way for families and friends to get fit together. Just 30 minutes of brisk walking on a daily basis can benefit your health and quality of life.

useful information:

Buses: Service 747 Leicester-Uppingham via Skeffington and Tugby (Mon-Sat)

Refreshments: Fox and Hounds, Tugby (Tel. 0116 259 8282)



Skeffington lies about 16km (10 miles) east of Leicester on the A47. These circular walks can be started at any point, but directions start from Skeffington. Skeffington gets its name from Scēaftingtūn, "settlement (Old English tūn) associated with Scēaf", a byname meaning 'shaft', 'spear'. Skeffington Hall has been in the possession of the Skeffington family, and their descendents since the 12th century. P – Skeffington village lanes